# OIL AND GAS PROJECTS IN THE WESTERN AMAZON: THREATS TO WILDERNESS, BIODIVERSITY

# AND INDIGENOUS PEOPLES

Matt Finer, Ph.D, Clinton N. Jenkins, Ph.D. Stuart L. Pimm, Ph.D, Brian Keane, and Carl Ross



This is a reprint of the article published in PLoS ONE online science journal in accordance with its Open-Access publication policy.

The text and figures in this reprint are identical to those published in PLoS One. This reprint contains additional pictures and captions.

Readers are encouraged to go to the PLoS ONE website to read and participate in the ongoing online comments and discussion about this paper: http://dx.plos.org/10.1371/journal.pone.0002932

#### The Authors

Matt Finer, Ph.D. - Corresponding Author - matt at SaveAmericasForests.org Staff Ecologist Save America's Forests

Clinton N. Jenkins, Ph.D.

Research Associate

Nicholas School of the Environment

Duke University

Stuart L. Pimm, Ph.D.

Doris Duke Professor of Conservation Ecology Nicholas School of the Environment Duke University

Extraordinary Professor Conservation Ecology Research Unit Department of Zoology and Entomology University of Pretoria, South Africa

Brian Keane

Director Land Is Life

Carl Ross

Director

Save America's Forests

Design, Layout: Carl Ross

Save America's Forests™/ Save the World's Forests™ Carl Ross, Director
4 Library Court, SE Washington, DC 20003 United States of America 202-544-9219
www.SaveAmericasForests.org www.Yasuni.ws www.SaveAmericasForestsFund.org www.SaveTheWorldsForests.org

Nicholas School of the Environment, Duke University, Durham, North Carolina, 27708, United States of America

Land Is Life, 18 Holyoke Road, Somerville, MA 02144, United States of America

All Photos copyright 2008 © Save America's Forests unless otherwise noted

© 2008 by Save America's Forests, the Authors. All rights reserved.

#### Acknowledgements

We would like to thank Ellie Happel, Peter Kostishack, Michael Valqui, Tim Killeen, Nigel Pitman, and two anonymous reviewers for helpful comments on earlier drafts of this work.

Front Cover: Yasuní National Park, Ecuador Photo© Save America's Forests

# **Table Of Contents**

Abstrac	ct	1
Introdu	uction	2
Results	<b>.</b>	5
	Peru	6
	Ecuador	6
	Bolivia	7
	Brazil	7
	Colombia	8
Discus	sion	9
	1. Roads	9
	2. Free, Prior, and Informed Consent	10
	3. Indigenous Peoples in Voluntary Isolation	11
	4. Strategic Environmental Assessment	12
	5. Role of International Community	13
Summa	ary	13
Method	ds	14
Referen	nces	15

# **Abstract**

## Background

The western Amazon is the most biologically rich part of the Amazon basin and is home to a great diversity of indigenous ethnic groups, including some of the world's last uncontacted peoples living in voluntary isolation. Unlike the eastern Brazilian Amazon, it is still a largely intact ecosystem. Underlying this landscape are large reserves of oil and gas, many yet untapped. The growing global demand is leading to unprecedented exploration and development in the region.

# Methodology/Principal Findings

We synthesized information from government sources to quantify the status of oil development in the western Amazon. National governments delimit specific geographic areas or "blocks" that are zoned for hydrocarbon activities, which they may lease to state and multinational energy companies for exploration and production. About 180 oil and gas blocks now cover ~688,000 km² of the western Amazon. These blocks overlap the most species-rich part of the Amazon. We also found that many of the blocks overlap indigenous territories, both titled lands and areas utilized by people s in voluntary isolation. In Ecuador and Peru, oil and gas blocks now cover more than two-thirds of the Amazon. In Bolivia and western Brazil, major exploration activities are set to increase rapidly.

### Conclusions/Significance

Without improved policies, the increasing scope and magnitude of planned extraction means that environmental and social impacts are likely to intensify. We review the most pressing oil- and gasrelated conservation policy issues confronting the region. These include the need for regional Strategic Environmental Impact Assessments and the adoption of roadless extraction techniques. We also consider the conflicts where the blocks overlap indigenous peoples' territories.

# Introduction

The western Amazon includes parts of Bolivia, Colombia, Ecuador, Peru, and western Brazil (Figure 1). It is one of the most biodiverse areas of the planet for many taxa, including plants, insects, amphibians, birds, and mammals [1-7]. The region maintains large tracts of intact tropical moist forest and has a high probability of stable climatic conditions in the face of global warming [8]. By contrast, the eastern Amazon in Brazil, where much of the global attention has focused, has a high probability of continued massive deforestation [9] and drought risk in the coming decades [10]. The western Amazonis also the home to many indigenous ethnic groups, including some of the world's last uncontacted peoples living in voluntary isolation [11-13].

Underlying this landscape of extraordinary biological and cultural diversity are large reserves of oil and gas, many yet untapped. Record oil prices and growing global demand are now stimulating unprecedented levels of new oil and gas exploration and extraction. It is the nations of the region, and not the indigenous peoples who live on much of the land, who assert their constitutional ownership of subsoil natural resources. National governments delimit specific geographic areas or "blocks" that are zoned for hydrocarbon activities, which they may lease to state and multinational energy companies for exploration and production..

Oil exploration in the western Amazon started as early as the 1920s in Peru [14] and Ecuador[15], with a production boom arriving in the 1970s. The subsequent three decades have seen numerous large projects, such as several oil projects in the central Ecuadorian Amazon, the Urucu gas project in Brazil, and the Camisea gas project in Peru.

Oil and gas development in the western Amazon has already caused major environmental and social impacts [16-19]. Direct impacts include deforestation for access roads, drilling platforms, and pipelines, and contamination from oil spills and wastewater discharges. The technologies of the 1970s era oil operations caused widespread contamination in the northern Ecuadorian [20-21] and northern Peruvian Amazon [22-23]. Even the much newer Camisea pipeline, which began operations in the fall of 2004, had five major spills in its first 18 months of operation [24]. A 1990s-era oil operation experienced a major spill in Ecuador's Yasuní region as recently as January 2008 [25]. There are also direct impacts associated with seismic testing activities during the exploration phase of projects [17, 26].

Indirect effects arise from the easy access to previously remote primary forest provided by new oil roads and pipeline routes, causing increased logging, hunting, and deforestation from human settlement [27-29]. For example, much of the extensive deforestation in the northern and central Ecuadorian Amazon followed colonization along the oil access roads [30-32].

Social impacts are also considerable. The national representative organizations of indigenous peoples in Ecuador (CONAIE) and the Peruvian Amazon (AIDESEP) have opposed new oil and gas projects, citing the widespread contamination from previous and current oil projects [33-34]. In both countries, local residents and indigenous peoples have taken legal actions against U.S. oil companies for allegedly dumping billions of gallons of toxic waste into the forests [35-37]. Intense opposition from indigenous peoples has stopped exploration in two leased blocks in Ecuador (Blocks 23 and 24) for over seven years [38]. Deforestation and colonization following road building has affected the core territory of several indigenous groups in Ecuador. Oil and gas projects in the territories of indigenous peoples in voluntary isolation have become highly contentious. These peoples, so named due to their decision of avoiding contact with the outside world [11], inhabit remote parts of the



Figure 1. Study area of the western Amazon.

western Amazon [11-13] and are extremely vulnerable because they lack resistance or immunity from outsiders' diseases [39]. First contact results in high rates of morbidity and mortality, with mortality estimates ranging between a third and half of the population within the first several years [11].

The extent and intensity of oil and gas exploration and development in the western Amazon may soon increase rapidly. Information on the future of oil and gas activities across the entire region is limited. Here, we quantify and map the extent of current and proposed oil and gas activity across the western Amazon using information from government and news sources. We document how the oil and gas blocks overlap areas of peak biodiversity, protected areas, and indigenous territories. Finally, we discuss policy options that might mitigate the impacts.

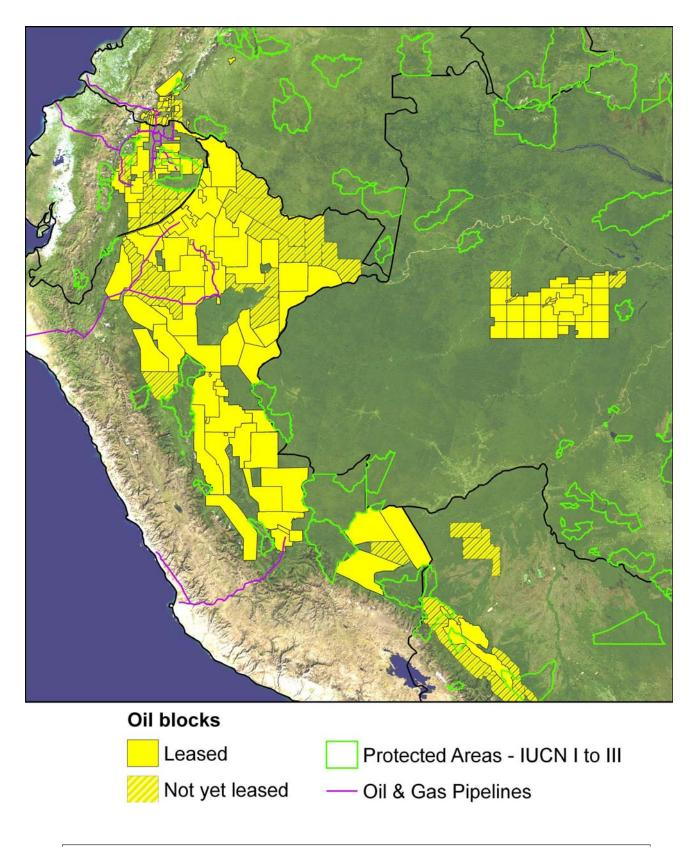


Figure 2. Oil and gas blocks in the western Amazon. Solid yellow indicates blocks already leased out to companies. Hashed yellow indicates proposed blocks or blocks still in the negotiation phase. Protected areas shown are those considered strictly protected by the IUCN (categories I to III).

# Results

There are now ~180 oil and gas blocks covering ~688,000 km² of forest in the western Amazon (Figure 2). At least 35 multinational oil and gas companies operate these blocks, which overlap the most species-rich part of the Amazon for amphibians, birds, and mammals (Figure 3). Oil and gas projects affect the forest of all western Amazonian nations, but to varying degrees. For example, in both Ecuador and Peru blocks now cover more than two-thirds of the Amazon, while in Colombia that fraction is less than one-tenth. In Bolivia and western Brazil, historical impacts are minimal, but the area open to oil and gas exploration is increasing rapidly.

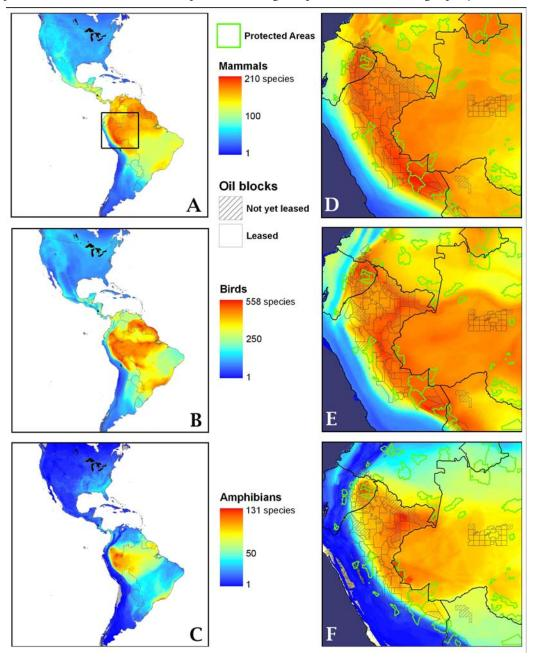


Figure 3. Overlap of oil and gas blocks with biodiversity and protected areas. The number of species of mammals (A), birds (B), and amphibians (C) across the Americas, where the highest diversity occurs in the western Amazon. Detailed view of the western Amazon region, outlined by the box in A, for mammals (D), birds (E), and amphibians (F). In this region hydrocarbon blocks overlap areas of exceptionally high biodiversity. Protected areas shown are those considered strictly protected by the IUCN (categories I to III).

5

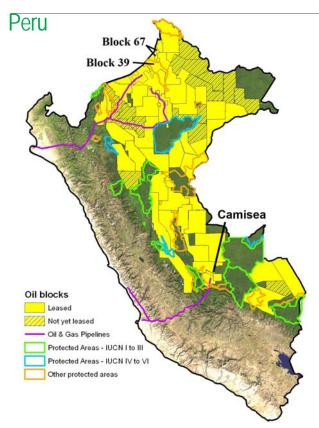


Figure 4. Focus on Peru. Oil and gas blocks in Peru, including all IUCN categorized Amazonian protected areas, protected areas not yet placed in an IUCN category, and key features discussed in the text.

In 2003, Peru reduced royalties to promote investment, sparking a new exploration boom. There are now 48 active blocks under contract with multinational companies in the Peruvian Amazon (Figure 4). The government has leased all but eight in just the past four years. At least 16 more blocks are likely to be signed in 2008. These 64 blocks cover ~72% of the Peruvian Amazon (~490,000 km<sup>2</sup>). The only areas fully protected from oil and gas activities are national parks and national and historic sanctuaries, which cover ~12% of the total Peruvian Amazon. However, 20 blocks overlap 11 less strictly protected areas, such as Communal Reserves and Reserved Zones. At least 58 of the 64 blocks overlay lands titled to indigenous peoples. Further, 17 blocks overlap areas that have proposed or created reserves for indigenous groups in voluntary isolation.

Several large recent oil discoveries in the remote forests on the Peruvian side of the Peru-Ecuador border will likely trigger a new wave of development. Initial estimates indicate over 500 million barrels in Blocks 67 and 39 (labeled in Figure 4), the former of which has recently begun its development phase [40]. Gas development in the Camisea region is likely to continue as well. A new gas discovery in the region announced in January 2008 brought the proven reserves of the Camisea area to over 15 trillion cubic feet. In addition, a wave of exploration is about to begin as the 40 blocks leased out over the last four years begin operations on the ground. In 2007 alone, the government approved the Environmental Impact Studies (EIS, see below) for 10 blocks that are set to begin immediate seismic testing and drilling of exploratory wells.

#### **Ecuador**

The Ecuadorian government has zoned ~65% of the Amazon for oil activities (~52,300 km²) (Figure 5). Blocks overlap the ancestral or titled lands of ten indigenous groups. Oil development began in the north in the 1970s. The oil frontier in Ecuador has now shifted south, where a quarter of Ecuador's untapped oil reserves lie in Yasuní National Park, the country's principal Amazonian national park. Unlike Peru, Ecuador permits oil and gas extraction in national parks. In January 2007, the Ecuadorian government, however, delimited a 7,580 km<sup>2</sup> "Zona Intangible" — an area off-limits to oil, gas, and logging activities via Presidential Decree in the southern part of Yasuní. It protects a portion of the territory of the Tagaeri and Taromenane, the country's two known indigenous groups in voluntary isolation. To the southwest of Yasuní, intense opposition [38] from indigenous peoples has stopped exploration in two leased blocks (Blocks 23 and 24) for over seven years. Just to the east of these two blocks, the entire southeastern part of the Ecuadorian Amazon has been zoned into blocks, but not yet offered to multinational oil companies. Newer oil

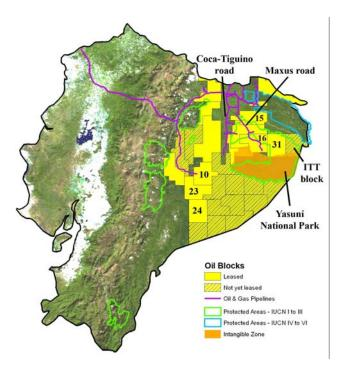


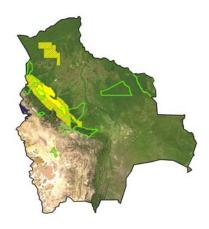
Figure 5. Focus on Ecuador. Oil and gas blocks in Ecuador, including all IUCN categorized Amazonian protected areas and key features discussed in the text. Oil blocks discussed in the text are numbered.

operations from the 1990s and this decade (Blocks 15, 16, and 31) have built new access roads into the primary forests of the Yasuní region. At the time of writing, Ecuador's Constituent Assembly just completed a new Constitution prohibiting extraction in protected areas except by Presidential petition in the name of national interest.

#### **Bolivia**

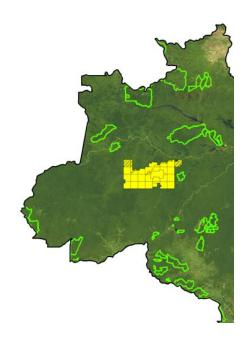
In Bolivia, two leased Amazonian exploration blocks cover ~15,000 km², including large parts of Madidi and Isiboro Securé National Parks and Pilon-Lajas Biosphere Reserve. Activity on these blocks has stalled for several years, but recent Bolivian newspaper reports indicate that exploration in this region is imminent [41]. Multinational oil companies operate these blocks,

but now the state oil companies of Bolivia and Venezuela are joining forces to explore the region. In August 2007, Bolivian President Evo Morales and Venezuelan President Hugo Chavez created a new company composed of the state oil companies of the two nations [42]. One of the primary tasks of this new company is to explore for oil in the newly created blocks surrounding Madidi.



#### **Brazil**

In 2005, the Brazilian government leased out 25 contiguous blocks surrounding the Urucu and Jurua gas fields in the state of Amazonas, bringing the total leased area to ~67,000 km<sup>2</sup>. These new



blocks lie within a largely intact part of the Brazilian Amazon [43]. The Urucu fields already contain producing gas wells, but the Jurua field, discovered in 1978, has yet to be exploited. A nearly 400 km roadless gas pipeline is being constructed to connect the Urucu gas fields to Manaus [44]. Another pipeline has been proposed to carry gas over 500 km to Porto Velho in the state of Rondônia. Brazil's National Petroleum Agency has also recently announced plans to look for oil and gas in the Amazonian state of Acre on the border with Peru and Bolivia [45].

### Colombia

In the Colombian Amazon, 35 exploration and production blocks (~12,300 km²) are concentrated within and around Putumayo Department on the border with Ecuador. Production in Putumayo peaked years ago, but much of the oil in this region and beyond may be yet untapped or undiscovered [46]. Colombia's Hydrocarbon Agency recently announced a new 2008 bidding round, featuring nine new blocks in Putumayo. Over 90% of the Colombian Amazon is currently free from oil activities.





Copyright ©Roy Fontaine **Woolly Monkey** 



Waorani Hunters With Blowguns in Yasuní, Ecuador

# **Discussion**

In sum, more than 180 oil and gas blocks now overlap the most species-rich part of the Amazon, including areas having the world's greatest known diversity of trees, insects, and amphibians. The threat to amphibians is of particular concern, not only because so much of their global diversity is concentrated in the western Amazon, but also because they are already the most threatened vertebrate taxa worldwide [5]. Many blocks also cover protected areas — such as national parks in Ecuador and Bolivia and a variety of lower-level protected areas in Peru — that were originally established for biodiversity protection.

Many of the oil and gas blocks are in remote areas and overlap indigenous territories, both titled lands and areas utilized by peoples in voluntary isolation. Moreover, the scope and magnitude of planned activity appears unprecedented. For example, of the 64 blocks now covering the Peruvian Amazon, all but eight have been created since 2004.

Oil and gas development in the western Amazon has already caused major environmental and social impacts. Given the increasing scope and magnitude of planned hydrocarbon activity, these problems are likely to intensify without improved policies.

It is to those policies that we now turn. We consider the impacts of roads, the requirement of free, prior and informed consent, the special needs of peoples living in voluntary isolation, the use of strategic environmental impact assessments, and the role of the international community. In each case, the policies adopted will have significant impacts one way or another on the region's biodiversity and the fate of its indigenous peoples. This is not an exhaustive list, but topics our experiences suggest are the most important.

#### Roads

Roads are one of the strongest correlates of Amazonian deforestation [47-48]. New access roads cause considerable direct impacts — such as habitat fragmentation — and often trigger even greater indirect impacts, such as colonization [30], illegal logging [49], and unsustainable hunting [27-28]. Animals often targeted by local and indigenous hunters are involved in key ecological processes such as seed dispersal and seed predation [50]. The overhunting of large primates, for example, has the potential to change the composition and spatial distribution of western Amazon



Copyright ©Save America's Forests

#### Petrobras Oil Company workers clear Yasuní forest in Ecuadoran Amazon to construct Petrobras oil road into Yasuní National Park

forests due to the loss of these important seed dispersers [51]. Even a rough extrapolation from the oil extraction in previous decades suggests that the planned wave of oil and gas activity may similarly fragment and degrade largely intact forests over huge areas in coming years and decades.



Copyright ©2008 Save America's Forests

#### Petrobras Road finished from Napo River south to nothern boundary of Yasuní National Park at Tiputini River

Two Amazonian modeling efforts indicate that deforestation is concentrated in the eastern and southern Brazilian Amazon — areas with high road density — but the western Amazon is largely intact due its remoteness and lack of roads [9, 43]. Oil and gas blocks, however, now fill much of these remote areas. A primary concern is that new oil and gas projects could bring a proliferation of new access routes throughout the western Amazon. Indeed, pending oil and gas projects are currently the primary threat to areas in eastern Ecuador (Blocks 31 and ITT), northern Peru (Blocks 39 and 67), Peru's Camisea region, Brazil's Urucu region, and Bolivia's Madidi region.

Oil access roads are a main catalyst of deforestation and associated impacts. A report from scientists working in Ecuador concluded that impacts along new access roads could not be adequately controlled or managed, particularly in regards to actions of the area's local or indigenous peoples [52]. The report, along with opposition by the Waorani indigenous people, pressured the Ecuadorian government, which banned Petrobras from building a road into Yasuní National Park in July 2005. The government forced the company to redesign the project without a major access road. As of this writing, Petrobras plans to use helicopters to transport all materials, supplies, equipment, and people to and from the well sites, with oil flowing out via a roadless pipeline. This decision by the Ecuadorian government might set an important precedent for policy: no new oil access roads through wilderness areas. A major

roadless oil project in Ecuador's Block 10 was the region's first example that such development is possible [53], and Block 15 also features a roadless pipeline with canopy bridges. Elimination of new roads could significantly reduce the impacts of most projects.

### Free, Prior and Informed Consent

Governments claim the authority to manage natural resources located on or below indigenous peoples territories for the public interest, while indigenous peoples claim that their rights to property and territory allow them the right to free, prior and informed Consent (FPIC) regarding proposed extractive projects on their lands [54-55].

The key distinction lies between consultation and consent. International law — namely the 1989 International Labour Organization's Indigenous and Tribal Peoples Convention No. 169 — clearly mandates that indigenous peoples be consulted



Copyright ©2008 Save America's Forests

Scientists, Waorani Leaders, and Ecuadoran Environment Ministry officials discuss problems with oil development in Yasuní. From Left: Stuart Pimm, Matt Finer, Waorani Women's President Alicia Cahuiya, Waorani President Vicente Enomenga, Waorani Vice President Moi Enomenga, Member of Ecuadorian Environment Ministry, Manuel Morocho of Indigenous Coalition CONAIE - 2006



Copyright ©2008 Save America's Forests

#### Waorani Hunter in Yasuní, Ecuador

about development projects on their territories [56]. Indeed, national regulations in Ecuador and Peru, for example, mandate such consultation [57-58]. The question is, do indigenous peoples have the right to reject a project planned on their territory after being properly consulted? The latest international instruments indicate "yes". The United Nations Declaration on the Rights of Indigenous Peoples — adopted by the General Assembly in 2007 — emphasizes FPIC prior to government approval of any project affecting indigenous lands or territories [59]. Also in 2007, the Inter-American Court on Human Rights issued a landmark ruling, Case of the Saramaka People v. Suriname, that the State must ensure the right of local peoples to give or withhold their consent in regard to development projects that may affect their territory [55].

A prerequisite for effective FPIC procedures is that indigenous peoples possess legal title to their traditional lands. The Inter-American Human Rights System has dealt extensively with this issue. In 1998, the Inter-American Commission found that it is a violation of the American Convention on Human Rights (Article 21, Right to Property)

for a government to grant an extractive concession without the consent of the indigenous peoples of the area. The Inter-American Court subsequently ruled that this right to property requires the titling of their traditional territory [60]. Although many communities and nationalities have obtained such title, others still have not (or else the process is incomplete). Given that most of the oil blocks in question are in indigenous areas, the resolution of who controls the land and its sub-surface resources will greatly influence the development of the region.

# Indigenous Peoples in Voluntary Isolation

The situations in Ecuador and Peru highlight two of the major issues concerning hydrocarbons and indigenous peoples in voluntary isolation: a lack of understanding of the full extent of the territories of peoples in voluntary isolation and debate regarding "intangibilidad" — or untouchablility — of their known territories.

In Ecuador, the government created a Zona Intangible (Untouchable Zone) to protect the territory of its two known isolated groups from oil development in 1999 and delimited the 7,580-km² zone via Presidential Decree in January 2007. However, testimonies from local indigenous Waorani indicate that signs of the Taromenane and Tagaeri are sometimes seen in areas that are covered by oil blocks, north of and outside the Zona Intangible. Moreover, the Taromenane speared to death an illegal logger outside the northern limit of the Zona Intangible in March 2008 [61], the clearest evidence to date that they range outside the demarcated zone.



Copyright ©2008 Carl Ross-Save America's Forests

# Oil facilities and pipelines along the Coca-Tiguino Road, Yasuní, Ecuador

In Peru, the Law for the Protection of Isolated Peoples in Voluntary Isolation (Law 28736) was passed in May of 2006, and implementing Regulations were issued by Presidential Decree in October 2007. The "untouchable" character of protective reserves for peoples in voluntary isolation may be broken for the exploitation of natural resources deemed by the state to be in the public interest, a loophole that allows extraction of oil and gas. Another major issue in Peru concerns hydrocarbon activities in areas formally proposed to be reserves for peoples in voluntary isolation. At least 15 blocks overlap such proposed reserves.

In May 2006, the Inter-American Commission on Human Rights granted precautionary measures in favor of the two known groups in voluntary isolation in the Ecuadorian Amazon, the Tagaeri and Taromenane, due to threats they face from oil activities and illegal logging. These measures call for the government to prohibit the entry of "third persons" — which would include oil companies — into their territory. In March 2007, the Inter-American Commission urged the Peruvian government, again through precautionary measures, to protect the indigenous peoples in voluntary isolation in the Madre de Dios region from threats posed by illegal logging. In 2007,

indigenous organizations made three more requests to the Inter-American Commission for precautionary measures needed to stem the threats to uncontacted peoples posed by oil and gas projects in Peru.

## Strategic Environmental Assessments

Nations of the region require project-specific Environmental Impact Studies (EIS) prior to oil and gas exploration or exploitation projects. The oil companies contract the firms to conduct the studies, a system that clearly lacks independent analysis. Moreover, there are typically no comprehensive analyses of the long-term, cumulative, and synergistic impacts of multiple oil and gas projects across a wider region, generally referred to as a Strategic Environmental Assessment (SEA) [62].



Copyright ©2008

Oil Spill in Yasuní in 2008 polluted water, killing fish and making water toxic for nearby Waorani village

In Peru, hydrocarbon blocks now overlap 20 protected areas. Thirteen of these protected areas preceded creation of the oil blocks and lack compatibility studies required by the Protected Areas Law [63]. An SEA could deal with these types of issues.

For example, in the Napo Moist Forest ecoregion of northern Peru, 28 blocks form a nearly continuous oil zone. There has been almost no regional planning, no analysis of the cumulative and long-term impacts, and no strategic planning for long-term protections of biodiversity and indigenous peoples. No national parks exist in the region, so there are no areas strictly off-limits to oil development. Indeed, the mass of oil blocks overlap two lower-level protected areas, several proposed protected areas, numerous titled indigenous territories, and a proposed Territorial Reserve to protect the indigenous peoples in voluntary isolation living in the core of the region. The development of proper SEAs would potentially reduce the negative impacts across the wider region of the western Amazon.

### Role of International Community

In 2006, over half of Ecuador's total oil production went to the United States, including nearly 90% of the heavy crude coming out of the controversial OCP pipeline [64-65]. Much of the oil feeding this pipeline comes from projects in sensitive areas, such as Yasuní National Park. In Peru, American, Canadian, European, and Chinese companies drive the exploration and exploitation of the Amazon.

Ecuador has proposed an innovative opportunity [66] for the world to share in the responsibility of protecting the Amazon. In April 2007, the President of Ecuador, Rafael Correa, announced that the government's preferred option for the largest untapped oil reserve, located beneath

Ecuador's principal Amazonian national park (Yasuní), is to leave it permanently underground in exchange for compensation from the international community. The oil fields, known as Ishpingo-Tiputini-Tambococha (ITT), are within one of the most remote and intact parts of Yasuní National Park, and are part of the ancestral territory of the Waorani.

### **Summary**

While the history of oil and gas extraction in the western Amazon is one of massive ecological and social disruption, the future need not repeat the past. Roadless extraction would greatly reduce environmental and social impacts. Proper attention to the rights of indigenous peoples and the outright protection of lands of peoples living in voluntary isolation, who, by definition cannot give informed consent, would bring exploration within widely accepted international norms of social justice. Disinterested, regional scale strategic environmental assessments would prevent piecemeal damage across large areas. Finally, the international community can play a role in widening the options available to the region's nations and its indigenous peoples.



Copyright ©Bejat McCracken

Amazon Poison Frog



Copyright ©Ricardo Kuehn **Harpy Eagle** 

#### Methods

Most data on oil blocks and pipelines are from government sources and were publicly available online at the time of submission. These include Colombia's Agencia Nacional de Hidrocarburos (http://www.anh.gov.co), Ecuador's Ministerio de Minas y Petróleos (http://www.menergia.gov.ec), Peru's Perupetro (http://www.perupetro.com.pe) and Ministerio de Energía y Minas (http:// www.minem.gob.pe/hidrocarburos/index.asp), Bolivia's Ministerio de Hidrocarburos y Energía (http://www.hidrocarburos.gov.bo), and Brazil's Agência Nacional do Petróleo, Gás Natural e Biocombustíveis (http://www.anp.gov.br). When necessary, downloaded maps of boundaries of oil blocks and their attributes were digitized using ArcGIS 9.2.

We also collected information from major newspapers of the region, particularly El Comercio in Ecuador and La Razon in Bolivia.

Boundaries of protected areas are from the World Database of Protected Areas [67]. We digitized the boundaries of Parque Nacional Ichigkat Muja - Cordillera Del Condor, Santiago – Comaina, and Sierra del Divisor from maps available from the Instituto Nacional de Recursos Naturales (http://www.inrena.gob.pe). We divided protected areas into strictly (I to III) and less strictly (IV to VI) protected groups according to the IUCN categories for protected areas [68]. These categories range

from I to VI, with lower numbers representing management to maintain natural ecosystems and processes, while higher numbers represent management oriented towards human recreation and sustainable resource extraction.

We converted biodiversity data for birds [69-70], mammals [71-72], and amphibians [73] to raster format and analyzed them in ArcGIS. For birds, we used only the breeding range for each species.

Size estimates of blocks were calculated using ArcGIS and verified by comparing to published accounts in government sources.

To calculate the percentage of Ecuadorian and Peruvian Amazon zoned into oil and gas blocks, we used the data in [74] for the size of the Ecuadorian Amazon (81,000 km²) and in [9] for the size of the Peruvian Amazon (677,048 km²). For the latter, see Table S2, Figure S2 from their Supplementary materials.

We analyzed indigenous territory maps in Peru [75] and Ecuador [R. Sierra, unpublished data] and recorded the number of overlaps with oil and gas blocks.



Copyright ©2008 Save America's Forests

Sunset in Pacaya-Samaria National Park, Peru. Ecotourism is an ecologically sustainable alternative to unsustainable resource extraction

# References

- 1 Steege H ter, Pitman NCA, Sabatier D, Castellanos H, van der Hout P, et al. (2003) A spatial model of tree a-diversity and β-density for the Amazon Region. Biodiversity and Conservation 12: 2255-2276.
- 2 Erwin TL, Pimienta MC, Murillo OE, AscheroV (2004) Mapping patterns of β-diversity for beetles across the western Amazon Basin: A preliminary case for improving conservation strategies. Proc Calif Acad Sci 56: 72–85.
- 3 Stotz DF, Fitzpatrick JW, Parker TE III, Moskowitz DK (1996) Neotropical Birds, Ecology and Conservation. Chicago: University of Chicago Press. 502 p.
- 4 Pimm SL, Jenkins CN (2005) Sustaining the Variety of Life. Scientific American 293: 66-73.
- 5 Young BE, Stuart SN, Chanson JS, Cox NA, Boucher TM (2004) Disappearing Jewels: The Status of New World Amphibians. Arlington: NatureServe.
- 6 Ceballos G, Ehrlich PR (2006) Global mammal distributions, biodiversity hotspots, and conservation. Proc Natl Acad Sci U S A 103: 19374-19379.
- 7 Ceballos G, Ehrlich PR, Soberon J, Salazar I, Fay JP (2005) Global Mammal Conservation: What Must We Manage? Science 309: 603-607.
- 8 Killeen TJ, Douglas M, Consiglio T, Jørgensen PM, Meika J (2007) Dry spots and wet spots in the Andean hotspot. J Biogeography 34: 1357-1373.
- 9 Soares-Filho BS, Nepstad DC, Curran LM, Cerqueira GC, Garcia RA, et al. (2006) Modeling conservation in the Amazon basin. Nature 440: 520-523.
- 10 Malhi Y, Roberts T, Betts R, Killeen T, Li W, et al. (2008) Climate change, deforestation, and the fate of the Amazon. Science 319:169-172.
- 11 Napolitano DA, Ryan AS (2007) The dilemma of contact: voluntary isolation and the impacts of gas exploitation on health and rights in the Kugapakori Nahua Reserve, Peruvian Amazon. Environ Res Lett 2: 1-12.
- 12 Gamboa Balbín C, Santillán Bartra A (2006) Régimen Especial Transectorial de Protección a favor de Pueblos Indígenas en Aislamiento y en Contacto Inicial. Lima: Bellido Ediciones EIRL. 256 p.
- 13 Grupo Internacional de Trabajo sobre Asuntos Indígenas (2007) Pueblos Indígenas en Aislamiento Voluntario y Contacto Inicial en la Amazonia y el Gran Chaco. Lima: TAREA Asociación Grafica Educativa. 386 p.
- 14 Hoy DR, Taube SA (1963) Power resources of Peru. Geogr Rev 53: 580-594.
- 15 Sawyer S (2004) Crude chronicles: indigenous politics, multinational oil, and neoliberalism in Ecuador. Durham: Duke University Press.
- 16 O'Rourke D, Connolly S (2003) Just oil? The distribution of environmental and social impacts of oil production and consumption. Ann Rev Environ Resour 28: 587-617.
- 17 Rosenfeld AB, Gordon D, Guerin-McManus M (2001) Reinventing the well: approaches to minimizing the environmental and social impact of oil development in the tropics. In: Bowles IA, Prickett GT, editors. Footprints in the jungle. New York: Oxford University Press. 332 p.
- 18 Wunder S (2003) Oil wealth and the fate of the forest. New York: Routledge.
- 19 The Energy & Biodiversity Initiative (2003) Integrating biodiversity conservation into oil and gas development. Washington DC: Conservation International.
- 20 Kimerling J (1991) Amazon crude. New York: Natural Resources Defense Council.
- 21 San Sebastián M, Hurtig AK (2004) Oil exploitation in the Amazon basin of Ecuador: a public health emergency. Pan Am J Publ Health 15: 205-211.

- 22 Martínez MO, Napolitano DA, MacLennan GJ, O'Callaghan C, Ciborowski S, et al. (2007) Impacts of petroleum activities for the Achuar people of the Peruvian Amazon: summary of existing evidence and research gaps. Environ Res Lett 2: 1-10.
- 23 EarthRights International, Racimos de Ungurahui, Amazon Watch (2007) A legacy of harm: Occidental Petroleum in indigenous territory in the Peruvian Amazon. Washington DC: EarthRights International.
- 24 Griffiths T (2007) Exigiendo responsabilidad al BID y la CFI en Camisea II: una revisión de estándares internacionales aplicables, y diligencia y conformidad debidas. San Francisco: Amazon Watch.
- 25 El Comercio (2008) Dos ministerios investigan el derrame de crudo en Orellana. Available: http://www2.elcomercio.com/solo\_texto\_search.asp?id\_noticia=109091&anio=2008&mes=2&dia=2. Accessed 2008 May 28.
- 26 Thomsen JB, Mitchell C, Piland R, Donnaway JR (2001) Monitoring impact of hydrocarbon exploration in sensitive terrestrial ecosystems: perspectives from Block 78 in Peru. In: Bowles IA, Prickett GT, editors. Footprints in the jungle. New York: Oxford University Press. 332 p.
- 27 Dew JL, Greenberg JA, Franzen M, Di Fiore A (2003) Road to extinction: GIS modeling of road development and hunting pressure on Amazonian primates. American Journal of Physical Anthropology S36: 89.
- 28 Franzen M (2006) Evaluating the sustainability of hunting: a comparison of harvest profiles across three Huaorani communities. Environ Conserv 33: 36-45.
- 29 The Energy & Biodiversity Initiative (2003) Integrating biodiversity conservation into oil and gas development. Washington DC: Conservation International.
- 30 Greenberg JA, Kefauver SC, Stimson HC, Yeaton CJ, Ustin SL (2005) Survival analysis of a neotropical rainforest using multitemporal satellite imagery. Remote Sensing of Environment 96: 202-211.
- 31 Bilsborrow RE, Barbieri A, and Pan WK (2004) Changes in population and land use over time in the Ecuadorian Amazon. Acta Amazonica 34: 635-647.
- 32 Sierra, R. (2000) Dynamics and patterns of deforestation in the Western Amazon: The Napo Deforestation Front, 1986-1996. Applied Geography 20:1-16
- 33 CONAIE (2008) III Congreso de las nacionalidades y pueblos del Ecuador CONAIE.
- 34 AIDESEP (2006) Resolución del Segundo Consejo de Coordinación Ampliado Nacional.
- 35 Baker DR (2008) Chevron could lose billions over Ecuador suit. San Francisco Chronicle. Available: http://www.sfgate.com/cgi-bin/article.cgi?f=/c/a/2008/04/03/BU8AVUOAE.DTL. Accessed 2008 June 2.
- 36 Hearn K (2008) For Peru's indians, lawsuit against big oil reflects a new era. Washington Post. Available: http://www.washingtonpost.com/wp-dyn/content/story/2008/01/31/ST2008013100037.html. Accessed 2008 June 2.
- 37 Los Angeles Times (2008) Indigenous peoples in South America are taking on big oil over decades of environmental abuse. Los Angeles Times. Available: http://www.latimes.com/news/printedition/opinion/la-ed-oil29mar29,0,7919857.story. Accessed 2008 June 2.
- 38 El Comercio (2007) El lío por la operación sigue en el bloque 23. Available: http://www.elcomercio.com/solo\_texto\_search.asp?id\_noticia=80942&anio=2007&mes=7&dia=17. Accessed 2008 May 28.
- 39 Alianza Internacional para la Protección de los Pueblos Indígenas Aislados (2005) Declaración de Belem sobre los pueblos indígenas aislados. In: Grupo Internacional de Trabajo sobre Asuntos Indígenas, editors. Pueblos Indígenas en Aislamiento Voluntario y Contacto Inicial en la Amazonia y el Gran Chaco. Lima: TAREA Asociación Grafica Educativa. pp. 376-381.
- 40 Bardales E (2008) Reservas probables iniciales en lotes 39 y 67 en Loreto sumarían 500 millones de barriles de petróleo. Andina. Available: http://www.andina.com.pe/Espanol/Noticia.aspx?id=5+hYDvGzN5Q=. Accessed 2008 June 2.

- 41 La Razon (2007) El Gobierno rehace el plan para YPFB, tras lo de Camiri. Available: http://www.la-razon.com/versiones/20070206\_005809/nota\_249\_387478.htm. Accessed 2008 June 2.
- 42 La Razon (2007) Bolivia y Venezuela invertirán \$us 670 millones en energía. Available: http://www.la-razon.com/versiones/20070809\_005993/nota 248 464376.htm. Accessed 2008 June 2.
- 43 Laurance WF, Cochrane MA, Bergen S, Fearnside PM, Delamônica P, et al. (2001) The future of the Brazilian Amazon. Science 291: 438-439.
- 44 Rohter L (2007) Vast pipelines in Amazon face challenges over protecting rights and rivers. New York Times. Available: http://www.nytimes.com/2007/01/21/world/americas/21pipeline.html Accessed 2008 June 2.
- 45 Associated Press (2007) Brazil to expand search for oil in Amazon. Available: http://www.msnbc.msn.com/id/21420635/. Accessed 2008 June 2.
- 46 Forero J (2004) Safeguarding Colombia's oil. New York Times. Available: http://www.nytimes.com/2004/10/22/business/worldbusiness/22colombia.html. Accessed 2008 June 2.
- 47 Laurance WF, Albernaz AKM, Schroth G, Fearnside PM, Bergen S, et al. (2002) Predictors of deforestation in the Brazilian Amazon. J Biogeography 29: 737-748.
- 48 Oliveira PJ, Asner GP, Knapp DE, Almeyda A, Galvan-Gildemeister R, et al. (2007) Land-use allocation protects the Peruvian Amazon. Science 317: 1233-1236.
- 49 Aguirre M (2007) ¡A quién le importan esas vidas!: Un reportaje sobre la tala ilegal en el Parque Nacional Yasuní. Quito: CICAME.
- 50 Wright SJ, Stoner KE, Beckman N, Corlett RT, Dirzo R, et al. (2007) The plight of large animals in tropical forests and the consequences for plant regeneration. Biotropica 39: 289–291.
- 51 Nuñez-Iturri G, Howe HF (2007) Bushmeat and the fate of trees with seeds dispersed by large primates in a lowland rain forest in western Amazonia. Biotropica 39: 348–354.
- 52 Scientists Concerned for Yasuní National Park (2004) Technical advisory report: The biodiversity of Yasuní National Park, its conservation significance, the impacts of roads therein, and our position statement.
- 53 Williams B (1999) ARCO's Villano project: improvised solutions in Ecuador's rainforest. Oil and Gas Journal 97: 19-26.
- 54 Perrault A, Herbertson K, Lynch OJ (2007) Partnerships for success in protected areas: the public interest and local community rights to prior informed consent (PIC). Georgetown International Environmental Law Review 19: 475-543.
- 55 Inter-American Court of Human Rights (2008) Case of the Saramaka People v. Suriname. Judgment of November 28, 2007.
- 56 International Labour Organisation (1989) Convention (No. 169) concerning Indigenous and Tribal Peoples in Independent Countries. Available: http://www.unhchr.ch/html/menu3/b/62.htm. Accessed 2008 June 02.
- 57 Decreto Ejecutivo Nº 3401 (2002) Reglamento de consulta y participación para la realización de actividades hidrocarburíferas. Registro Oficial Nº 728.
- 58 Decreto Supremo Nº 012-2008-EM (2008) Reglamento de participación ciudadana para la realización de actividades de hidrocarburos. Normas Legales Nº 10144: 366931-366936.
- 59 United Nations (2007) United Nations Declaration on the Rights of Indigenous Peoples. Available: http://www2.ohchr.org/english/issues/indigenous/declaration.htm. Accessed 2008 May 28.
- 60 Arizona Journal of International and Comparative Law (2002) The Case of the Mayagna (Sumo) Awas Tingni Community v. Nicaragua. Volume 19(1). Available: http://www.law.arizona.edu/Journals/AJICL/AJICL2002/vol191.htm. Accessed 2008 May 28.
- 61 El Comercio (2008) Un maderero falleció lanceado. Available: http://www.elcomercio.com/solo\_texto\_search.asp?id\_noticia=113332&anio=2008&mes=3&dia=4. Accessed 2008 May 28.

- 62 Convention on Biological Diversity (2002) Decisions from meetings of the Conference of the Parties VI/7: Identification, monitoring, indicators and assessments. Available: http://www.biodiv.org/decisions/default.aspx?m=COP-06&id=7181&lg=0. Accessed 2008 May 28.
- 63 Gamboa Balbín CL (2007) Superposición irregular de lotes de hidrocarburos con Áreas Naturales Protegidas y Reservas Territoriales Existentes. Lima: Derecho, Ambiente y Recursos Naturales.
- 64 Ministerio de Minas y Petróleos (2006) Unidad de administración y fiscalización del OCP: estadísticas 2006. Available: http://www.menergia.gov.ec/secciones/hidrocarburos/HidroFiscalizacion4.html. Accessed 2008 May 28.
- 65 Energy Information Administration (2008) Country Analysis Briefs-Ecuador. Available: http://www.eia.doe.gov/emeu/cabs/Ecuador/Oil.html. Accessed 2008 May 28.
- 66 Boedt P, Martínez E (2008) Keep oil underground: the only way to fight climate change. Quito: Oilwatch 74 p.
- 67 UNEP-WCMC, IUCN World Commission on Protected Areas (2007) World Database on Protected Areas 2007 web-download. Available: http://www.unep-wcmc.org/wdpa/. Accessed 2008 June 2.
- 68 IUCN (1994) Guidelines for Protected Area Management Categories. CNPPA with the assistance of WCMC. IUCN, Gland, Switzerland and Cambridge, UK.
- 69 Ridgely RS, Allnutt TF, Brooks T, McNicol DK, Mehlman DW, et al. (2005) Digital distribution maps of the birds of the Western Hemisphere, version 2.1. Arlington: NatureServe.
- 70 NatureServe in collaboration with Robert Ridgely, James Zook, The Nature Conservancy Migratory Bird Program, Conservation International CABS, World Wildlife Fund US, and Environment Canada WILDSPACE.
- 71 Patterson BD, Ceballos G, Sechrest W, Tognelli MF, Brooks T, et al. (2005) Digital distribution maps of the mammals of the Western Hemisphere, version 2.0. Arlington: NatureServe.
- 72 NatureServe in collaboration with Bruce Patterson, Wes Sechrest, Marcelo Tognelli, Gerardo Ceballos, The Nature Conservancy—Migratory Bird Program, Conservation International—CABS, World Wildlife Fund—US, and Environment Canada—WILDSPACE.
- 73 IUCN, Conservation International, NatureServe (2006) Global amphibian assessment, version 1.1. Available: http://www.globalamphibians.org. Accessed 2007 September 01.
- 74 Sierra R, Campos F, Chamberlin J (2002) Assessing biodiversity conservation priorities: ecosystem risk and representativeness in continental Ecuador. Landscape and Urban Planning 59:95-110.
- 75 Instituto de Bien Comun (2008) Titled native communities, existing and proposed Territorial Reserves for isolated indigenous people, natural protected areas and hydrocarbon blocks in the Amazon.